creative minds safe hands

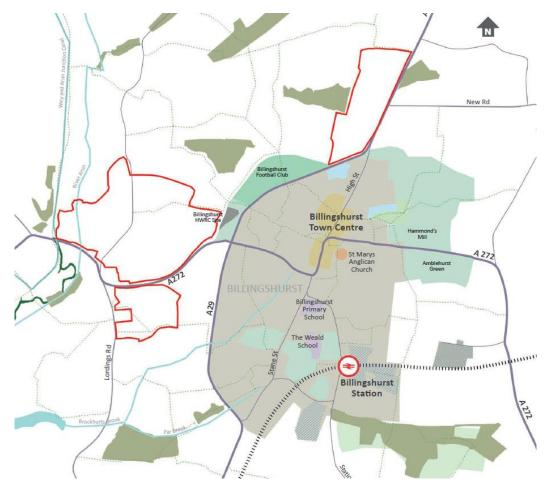


Land West of Billingshurst

Neighbourhood Plan Steering Group 9th May 2019





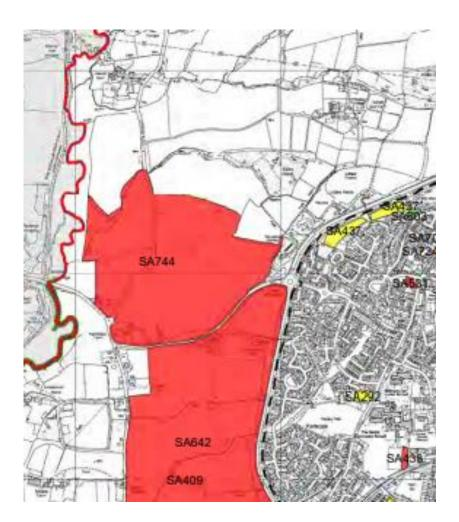


Site is owned by a local farming family who have lived & farmed in the area for decades









Large part of site was in 2018 SHELAA but rejected as 'not currently developable' as should be allocated through HDPF or a made NP to be acceptable



Objectives of the Billingshurst Neighbourhood Plan

OBJECTIVE 1: Contribute to the district-wide housing requirement and needs of the Parish, including more affordable housing (of all types) as well as housing that addresses the needs of younger and older residents.

OBJECTIVE 2: To ensure new housing reflects the high quality local vernacular in the parish in terms of building style and materials and maximises sustainable energy as part of housing design.

OBJECTIVE 3: Ensure that the provision of local infrastructure and facilities including doctors' surgeries and schools is adequate to address the needs of existing and future residents.

OBJECTIVE 4: Improve transport and movement, in particular through non-car modes, specifically ensuring there is a safe environment for pedestrians and cyclists as well as motorists.

OBJECTIVE 5: Strengthen, support and promote local economic activity in all retail, industrial, commercial and professional activities and ensure they are focused in appropriate areas of the parish.

OBJECTIVE 6: Ensure that development is sensitively designed to be attractive, to minimise flood risk, mitigate climate change, promote biodiversity and reduce our carbon footprint.

OBJECTIVE 7: Protect green spaces of value to the community and maintain a high quality natural and historic environment, in particular protecting buildings of local historic interest.

• NP Option Development Workshop: Final Report, Feb. 2018



7 objectives into 4 'hybrid' objectives at workshops:

- 1. Deliver housing that addresses local needs and is of a high quality of design and layout
- 2. Ensure the provision of local facilities and infrastructure is adequate for future residents
- 3. Strengthen the retail, industrial, commercial and professional activities in the parish
- 4. Improve transport and movement, especially for pedestrians and cyclists



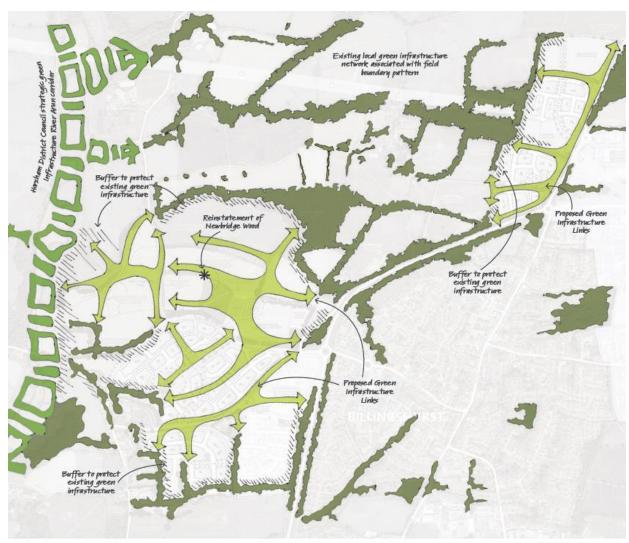






- Improvement to roundabout on land owned by applicant
- Additional access to countryside
- Landscape setting with small housing parcels
- Buffer to Ancient
 Woodland
- Links to Jubilee Fields





Green Infrastructure Diagram





creative minds safe hands



Thank you

Contact us at: chris.lyons@wyg.com

Dr Chris Lyons BSc (Hons), Dip.T.P., MPhil, PhD (LSE), MRTPI

